July 31 WPIC field trip participants

U.S. Bureau of Reclamation, Montana Area Office

• Rita Frasure, water right specialist

Helena Valley Irrigation District

• Glen Hart, supervisor

City of Helena

• Ron Alles, city manager

Department of Natural Resources and Conservation

- Jan Langel, administrator, Water Resources Division
- Brian Gartland, Helena Regional Office

Department of Environmental Quality

- Tim Davis, administrator, Water Quality Division
- Paul LaVigne, supervisor, Wastewater State Revolving Fund

Lewis and Clark County Water Quality Protection District

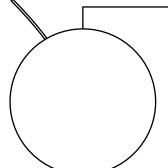
- Jennifer McBroom, community outreach and watershed coordinator
- James Swierc, hydrogeologist

Department of Fish, Wildlife and Parks

- Mike McLane, water conservation specialist
- Eric Roberts, fisheries biologist

Montana Bureau of Mines and Geology

• John Metesh, state geologist



Helena Regulating Reservoir, York Road (approx. 1:30 p.m.)

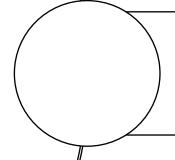
How does water get to the reservoir? (HVID, city, BuRec)

Where does water go from the reservoir? (HVID, city)

What are water rights issues (enf. proj, permits, exempt wells) in Helena Valley? (DNRC)

What is known about the valley aquifer? (MBMG, WQPD)

How are these issues similar around the state? (all)

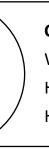


Prickly Pear Fishing Access Site, York Road (approx. 2:30 p.m.)

How does water quantity and quality affect fish, wildlife, and recreation? (FWP)

What are other water quality issues in the Helena Valley? (WQPD, DEQ)

How are these issues similar around the state? (all)



City of Helena WWTP, 2108 Custer Ave. E. (approx. 3:15 p.m.)

What are future issues for discharge permitting? (DEQ, city)

How will the city provide water in the future? (city)

How are these issues similar around the state? (all)